

CURRENT PROTECTION AND CONDITION ASSESSMENT 2024

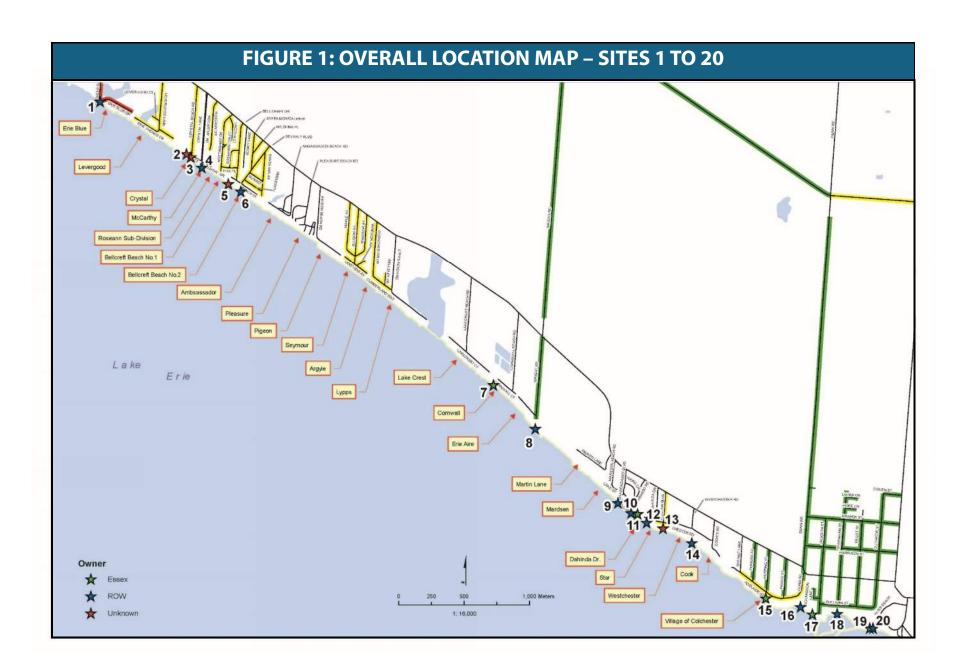
TABLE OF CONTENTS

FIGURE 1: OVERALL LOCATION MAP – SITES 1 TO 20	4
FIGURE 2: OVERALL LOCATION MAP – SITES 21 TO 25	5
SITE #1 - RIGHT-OF-WAY AT GOODCHILD BEACH	6
SITE #2- CRYSTAL BEACH (ADJACENT TO RIGHT-OF-WAY)	9
SITE #3- RIGHT-OF-WAY OF CRYSTAL BEACH & CRYSTAL LANE (ADJACENT TO & ALONG BACK OF THE LOTS OF CRYSTAL COUR	T) 12
SITE #4- RIGHT-OF-WAY OF MCCARTHY ROAD	15
SITE #5- PROPERTY AT THE END OF WASHINGTON COURT (UNKNOWN OWNER)	18
SITE #6- RIGHT-OF-WAY AT BONDY LANE & BEVERLY BOULEVARD	22
SITE #7- COLCHESTER SANITARY TREATMENT PLANT PROPERTY	25
SITE #8- RIGHT-OF-WAY OF WRIGHT ROAD	28
SITE #9- RIGHT-OF-WAY OF KAYOSHIK ROAD (WEST SIDE)	31
SITE #10 – RIGHT-OF-WAY OF KAYOSHIK ROAD (EAST SIDE)	35
SITE #11 – KAYOSHIK ROAD - PALEN DRAIN AT LAKE ERIE	38
SITE #12 – RIGHT-OF-WAY OF DAHINDA DRIVE	41
SITE #13 – PROPERTY AT THE END OF MCCLAIN BOULEVARD (UNKNOWN OWNER)	45
SITE #14 – RIGHT-OF-WAY OF WESTCHESTER ROAD	49
SITE #15 – PROPERTY AT THE END OF HERRING AVENUE	52
SITE #16 – RIGHT-OF-WAY OF DUNN ROAD	55
SITE #17 – COLCHESTER BEACH PROPERTY	58

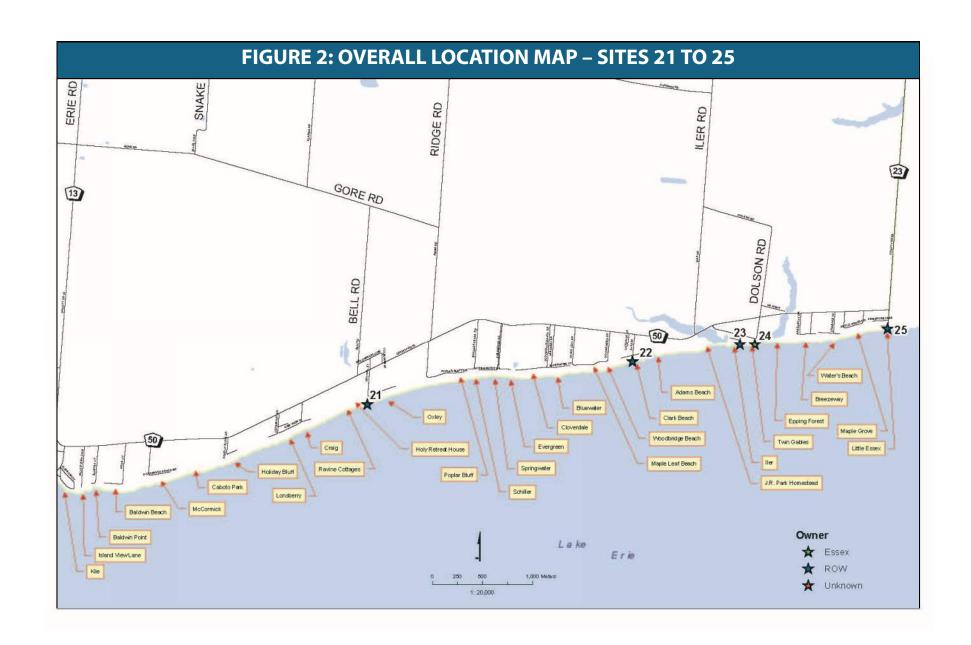


SITE #18 – RIGHT-OF-WAY OF SYDENHAM STREET	61
SITE #19 – COLCHESTER WATER TREATMENT PUMP STATION PROPERTY	64
SITE #20 – RIGHT-OF-WAY OF CLITHEROW STREET	67
SITE #21 – RIGHT-OF-WAY OF VICTORIA STREET	70
SITE #22 – RIGHT-OF-WAY OF PARK STREET	73
SITE #23 – RIGHT-OF-WAY OF ILER BEACH ROAD	76
SITE #24 – RIGHT-OF-WAY OF TWIN GABLES DRIVE	79
SITE #25 – RIGHT-OF-WAY OF ARNER TOWNLINE	83











SHORELINE PROTECTION INVENTORY			
PROPERTY DESCRIPTION:		INSPECTED BY:	DATE OF SITE VISIT:
Site # 1: Right-of-Way at Good	dchild Beach	Matt Rodrigues, C.E.T.	April 22, 2024
	CURRENT P	ROTECTION	
NONE	SHEET PILE WALL	ARMOUR STONE X	OTHER/DESCRIPTION X (GABION)
	CURRENT (CONDITION	
GOOD X	MODERATE	POOR	SEVERE
	DESCRIPTION OF CU	RRENT CONDITIONS:	
N	lixture of armour stone and ga	abion rocks. No erosion prese	nt.



PROPERTY DESCRIPTION:

INSPECTED BY:

DATE OF SITE VISIT:


Site # 1: Right-of-Way at Goodchild Beach

Matt Rodrigues, C.E.T.

April 22, 2024









PROPERTY DESCRIPTION:


INSPECTED BY:

DATE OF SITE VISIT:

Site # 1: Right-of-Way at Goodchild Beach

Matt Rodrigues, C.E.T.

April 22, 2024





SHORELINE PROTECTION INVENTORY			
PROPERTY DESCRIPTION:		INSPECTED BY:	DATE OF SITE VISIT:
Site # 2: Crystal Beach (Adjace	ent to Right-of-Way)	Matt Rodrigues, C.E.T.	April 22, 2024
	CURRENT P	ROTECTION	
NONE X	SHEET PILE WALL	ARMOUR STONE	OTHER/DESCRIPTION
	CURRENT	CONDITION	
GOOD X	MODERATE	POOR	SEVERE
	DESCRIPTION OF CU	RRENT CONDITIONS:	
	Sand beach in	good condition.	



PROPERTY DESCRIPTION:

INSPECTED BY:

DATE OF SITE VISIT:

Site # 2: Crystal Beach (Adjacent to Right-of-Way)

Matt Rodrigues, C.E.T.

April 22, 2024





PROPERTY DESCRIPTION:

INSPECTED BY:

DATE OF SITE VISIT:

Site # 2: Crystal Beach (Adjacent to Right-of-Way)

Matt Rodrigues, C.E.T.

April 22, 2024





SHORELINE PROTECTION INVENTORY				
PROPERTY DESCRIPTION:		INSPECTED BY:	DATE OF SITE VISIT:	
Site # 3: Right-of-Way of Cryst (adjacent to & along the back		Matt Rodrigues, C.E.T.	April 22, 2024	
	CURRENT P	ROTECTION		
NONE	SHEET PILE WALL	ARMOUR STONE X	OTHER/DESCRIPTION X (CONCRETE WALL)	
	CURRENT (CONDITION		
GOOD	MODERATE X	POOR	SEVERE	
	DESCRIPTION OF CU	RRENT CONDITIONS:		
	Piled up tree brai	nches are present.		



PROPERTY DESCRIPTION:

INSPECTED BY:


DATE OF SITE VISIT:


Site # 3: Right-of-Way of Crystal Beach & Crystal Lane (adjacent to & along the back of the lots of Crystal Court)

Matt Rodrigues, C.E.T.

April 22, 2024









PROPERTY DESCRIPTION:

INSPECTED BY:

DATE OF SITE VISIT:

Site # 3: Right-of-Way of Crystal Beach & Crystal Lane (adjacent to & along the back of the lots of Crystal Court)

Matt Rodrigues, C.E.T.

April 22, 2024

LOCATION MAP Shoreline Owner Unknown Road Ownership Privately Owned Owned and assumed by Town of Essex Owned but not assumed by Town of Essex



SHORELINE PROTECTION INVENTORY					
PROPERTY DESCRIPTION:		INSPECTED BY:	DATE OF SITE VISIT:		
Site # 4: Right-of-Way of McCa	arthy Road	Matt Rodrigues, C.E.T.	April 22, 2024		
	CURRENT F	PROTECTION			
NONE X	SHEET PILE WALL	ARMOUR STONE	OTHER/DESCRIPTION		
	CURRENT	CONDITION			
GOOD X	MODERATE	POOR	SEVERE		
	DESCRIPTION OF CU	IRRENT CONDITIONS:			
	A beach in go	ood condition.			



PROPERTY DESCRIPTION:

INSPECTED BY:

DATE OF SITE VISIT:

Site # 4: Right-of-Way of McCarthy Road

Matt Rodrigues, C.E.T.

April 22, 2024









PROPERTY DESCRIPTION:

INSPECTED BY:

DATE OF SITE VISIT:

Site # 4: Right-of-Way of McCarthy Road

Matt Rodrigues, C.E.T.

April 22, 2024





	SHORELINE PROTE	ECTION INVENTORY	
PROPERTY DESCRIPTION:		INSPECTED BY:	DATE OF SITE VISIT:
Site # 5: Property at the End ((Unknown Owner)	of Washington Court	Matt Rodrigues, C.E.T.	April 22, 2024
	CURRENT F	PROTECTION	
NONE	SHEET PILE WALL	ARMOUR STONE X	OTHER/DESCRIPTION
	CURRENT	CONDITION	
GOOD X	MODERATE	POOR	SEVERE
	DESCRIPTION OF CL	JRRENT CONDITIONS:	
	A mixture of beac	h and armour stone	



PROPERTY DESCRIPTION:


INSPECTED BY:

DATE OF SITE VISIT:

Site # 5: Property at the End of Washington Court (Unknown Owner)

Matt Rodrigues, C.E.T.

April 22, 2024







PROPERTY DESCRIPTION:

INSPECTED BY:

DATE OF SITE VISIT:

Site # 5: Property at the End of Washington Court (Unknown Owner)

Matt Rodrigues, C.E.T.

April 22, 2024









PROPERTY DESCRIPTION:

INSPECTED BY:

DATE OF SITE VISIT:

Site # 5: Property at the End of Washington Court (Unknown Owner)

Matt Rodrigues, C.E.T.

April 22, 2024

LOCATION MAP 670-14900 Shoreline Owner Road Ownership Privately Owned Owned and assumed by Town of Essex



SHORELINE PROTECTION INVENTORY				
PROPERTY DESCRIPTION:		INSPECTED BY:	DATE OF SITE VISIT:	
Site # 6: Right-of-Way at Bond	ly Lane & Beverly Boulevard	Matt Rodrigues, C.E.T.	April 22, 2024	
	CURRENT F	ROTECTION		
NONE X	SHEET PILE WALL	ARMOUR STONE	OTHER/DESCRIPTION	
	CURRENT	CONDITION		
GOOD	MODERATE X	POOR	SEVERE	
	DESCRIPTION OF CU	IRRENT CONDITIONS:		
	Beach in moderate condition.			



PROPERTY DESCRIPTION:

INSPECTED BY:

DATE OF SITE VISIT:

Site # 6: Right-of-Way at Bondy Lane & Beverly Boulevard

Matt Rodrigues, C.E.T.

April 22, 2024







PROPERTY DESCRIPTION:

INSPECTED BY:

DATE OF SITE VISIT:

Site # 6: Right-of-Way at Bondy Lane & Beverly Boulevard

Matt Rodrigues, C.E.T.

April 22, 2024





SHORELINE PROTECTION INVENTORY			
PROPERTY DESCRIPTION:		INSPECTED BY:	DATE OF SITE VISIT:
Site # 7: Colchester Sanitary T	reatment Plant Property	Matt Rodrigues, C.E.T.	April 22, 2024
	CURRENT P	ROTECTION	
NONE	SHEET PILE WALL X	ARMOUR STONE	OTHER/DESCRIPTION Beach
	CURRENT	CONDITION	
GOOD X	MODERATE	POOR	SEVERE
	DESCRIPTION OF CU	RRENT CONDITIONS:	
	Wall and beach i	n good condition.	



PROPERTY DESCRIPTION:

INSPECTED BY:

DATE OF SITE VISIT:

Site # 7: Colchester Sanitary Treatment Plant Property

Matt Rodrigues, C.E.T.

April 22, 2024







PROPERTY DESCRIPTION:


INSPECTED BY:

DATE OF SITE VISIT:

Site # 7: Colchester Sanitary Treatment Plant Property

Matt Rodrigues, C.E.T.

April 22, 2024





SHORELINE PROTECTION INVENTORY				
PROPERTY DESCRIPTION:		INSPECTED BY:	DATE OF SITE VISIT:	
Site # 8: Right-of-Way of Wrig	ht Road	Matt Rodrigues, C.E.T.	April 22, 2024	
	CURRENT P	ROTECTION		
NONE	SHEET PILE WALL	ARMOUR STONE X	OTHER/DESCRIPTION X – CONCRETE PIECES	
	CURRENT	CONDITION		
GOOD	MODERATE X	POOR	SEVERE	
	DESCRIPTION OF CU	IRRENT CONDITIONS:		
	Armour stone wall with concre	te pieces in moderate conditi	on.	



PROPERTY DESCRIPTION:

INSPECTED BY:


DATE OF SITE VISIT:

Site #8: Right-of-Way of Wright Road

Matt Rodrigues, C.E.T.

April 22, 2024







PROPERTY DESCRIPTION:


INSPECTED BY:

DATE OF SITE VISIT:

Site #8: Right-of-Way of Wright Road

Matt Rodrigues, C.E.T.

April 22, 2024





SHORELINE PROTECTION INVENTORY				
PROPERTY DESCRIPTION:		INSPECTED BY:	DATE OF SITE VISIT:	
Site # 9: Right-of-Way of Kayo	shik Road (West Side)	Matt Rodrigues, C.E.T.	April 22, 2024	
	CURRENT P	ROTECTION		
NONE	SHEET PILE WALL	ARMOUR STONE X	OTHER/DESCRIPTION X - GABION	
	CURRENT (CONDITION		
GOOD X	MODERATE	POOR	SEVERE	
	DESCRIPTION OF CU	RRENT CONDITIONS:		
	Armour and Gabion stor	e in very good condition.		



PROPERTY DESCRIPTION:

INSPECTED BY:

DATE OF SITE VISIT:

Site # 9: Right-of-Way of Kayoshik Road (West Side)

Matt Rodrigues, C.E.T.

April 22, 2024







PROPERTY DESCRIPTION:

INSPECTED BY:

DATE OF SITE VISIT:

Site # 9: Right-of-Way of Kayoshik Road (West Side)

Matt Rodrigues, C.E.T.

April 22, 2024







PROPERTY DESCRIPTION:

INSPECTED BY:

DATE OF SITE VISIT:

Site # 9: Right-of-Way of Kayoshik Road (West Side)

Matt Rodrigues, C.E.T.

April 22, 2024





SHORELINE PROTECTION INVENTORY			
PROPERTY DESCRIPTION:		INSPECTED BY:	DATE OF SITE VISIT:
Site # 10: Right-of-Way of Kay	oshik Road (East Side)	Matt Rodrigues, C.E.T.	April 22, 2024
	CURRENT P	ROTECTION	
NONE	SHEET PILE WALL	ARMOUR STONE X	OTHER/DESCRIPTION
	CURRENT (CONDITION	
GOOD X	MODERATE	POOR	SEVERE
	DESCRIPTION OF CU	RRENT CONDITIONS:	
	Armour stone wall	in good condition.	



PROPERTY DESCRIPTION:


INSPECTED BY:


DATE OF SITE VISIT:

Site # 10: Right-of-Way of Kayoshik Road (East Side)

Matt Rodrigues, C.E.T.

April 22, 2024







PROPERTY DESCRIPTION:

INSPECTED BY:

DATE OF SITE VISIT:

Site # 10: Right-of-Way of Kayoshik Road (East Side)

Matt Rodrigues, C.E.T.

April 22, 2024







SHORELINE PROTECTION INVENTORY				
PROPERTY DESCRIPTION:		INSPECTED BY:	DATE OF SITE VISIT:	
Site # 11: Kayoshik Road – Pa	len Drain at Lake Erie	Matt Rodrigues, C.E.T.	April 22, 2024	
	CURRENT P	ROTECTION		
NONE	SHEET PILE WALL	ARMOUR STONE	OTHER/DESCRIPTION	
	CURRENT	CONDITION		
GOOD	MODERATE X	POOR	SEVERE	
	DESCRIPTION OF CU	RRENT CONDITIONS:		
	Beach front in d	ecent condition.		



PROPERTY DESCRIPTION:

INSPECTED BY:


DATE OF SITE VISIT:

Site # 11: Kayoshik Road – Palen Drain at Lake Erie

Matt Rodrigues, C.E.T.

April 22, 2024







PROPERTY DESCRIPTION:

INSPECTED BY:

DATE OF SITE VISIT:

Site # 11: Kayoshik Road – Palen Drain at Lake Erie

Matt Rodrigues, C.E.T.

April 22, 2024





SHORELINE PROTECTION INVENTORY				
PROPERTY DESCRIPTION:		INSPECTED BY:	DATE OF SITE VISIT:	
Site # 12: Right-of-Way of Dal	ninda Drive	Matt Rodrigues, C.E.T.	April 23, 2024	
	CURRENT P	ROTECTION		
NONE	SHEET PILE WALL	ARMOUR STONE X	OTHER/DESCRIPTION X - GABION	
	CURRENT (CONDITION		
GOOD X	MODERATE	POOR	SEVERE	
	DESCRIPTION OF CU	RRENT CONDITIONS:		
	Mix of gabion and armou	r stone in good condition.		



PROPERTY DESCRIPTION:


INSPECTED BY:


DATE OF SITE VISIT:

Site # 12: Right-of-Way of Dahinda Drive

Matt Rodrigues, C.E.T.

April 23, 2024







PROPERTY DESCRIPTION:


INSPECTED BY:


DATE OF SITE VISIT:

Site # 12: Right-of-Way of Dahinda Drive

Matt Rodrigues, C.E.T.

April 23, 2024







PROPERTY DESCRIPTION:

INSPECTED BY:

DATE OF SITE VISIT:

Site # 12: Right-of-Way of Dahinda Drive

Matt Rodrigues, C.E.T.

April 23, 2024





SHORELINE PROTECTION INVENTORY				
PROPERTY DESCRIPTION:		INSPECTED BY:	DATE OF SITE VISIT:	
Site # 13: Property at the end (Unknown Owner)	of McClain Boulevard	Matt Rodrigues, C.E.T.	April 23, 2024	
	CURRENT P	ROTECTION		
NONE	SHEET PILE WALL	ARMOUR STONE X	OTHER/DESCRIPTION	
	CURRENT (CONDITION		
GOOD X	MODERATE	POOR	SEVERE	
	DESCRIPTION OF CU	RRENT CONDITIONS:		
	Armour stone wal	l in good condition		



PROPERTY DESCRIPTION:


INSPECTED BY:

DATE OF SITE VISIT:

Site # 13: Property at the end of McClain Boulevard (Unknown Owner)

Matt Rodrigues, C.E.T.

April 23, 2024





PROPERTY DESCRIPTION:

INSPECTED BY:

DATE OF SITE VISIT:

Site # 13: Property at the end of McClain Boulevard (Unknown Owner)

Matt Rodrigues, C.E.T.

April 23, 2024





SHORELINE PROTECTION INVENTORY				
PROPERTY DESCRIPTION:		INSPECTED BY:	DATE OF SITE VISIT:	
Site # 14: Right-of-Way of We	stchester Road	Matt Rodrigues, C.E.T.	April 23, 2024	
	CURRENT P	ROTECTION		
NONE	SHEET PILE WALL	ARMOUR STONE X	OTHER/DESCRIPTION X - GABION	
	CURRENT (CONDITION		
GOOD	MODERATE X	POOR	SEVERE	
	DESCRIPTION OF CU	RRENT CONDITIONS:		
	Armour stone and gabio	n in moderate condition.		



PROPERTY DESCRIPTION:

INSPECTED BY:

DATE OF SITE VISIT:

Site # 14: Right-of-Way of Westchester Road

Matt Rodrigues, C.E.T.

April 23, 2024







PROPERTY DESCRIPTION:

INSPECTED BY:

DATE OF SITE VISIT:

Site # 14: Right-of-Way of Westchester Road

Matt Rodrigues, C.E.T.

April 23, 2024







PROPERTY DESCRIPTION: INSPECTED BY: DATE OF SITE VISIT:

Site # 14: Right-of-Way of Westchester Road Matt Rodrigues, C.E.T. April 23, 2024

LOCATION MAP Shoreline Owner Road Ownership Owned but not assumed by Town of Essex



SHORELINE PROTECTION INVENTORY				
PROPERTY DESCRIPTION:		INSPECTED BY:	DATE OF SITE VISIT:	
Site # 15: Property at the End	of Herring Avenue	Matt Rodrigues, C.E.T.	April 23, 2024	
	CURRENT P	ROTECTION		
NONE X	SHEET PILE WALL	ARMOUR STONE	OTHER/DESCRIPTION	
	CURRENT	CONDITION		
GOOD	MODERATE	POOR X	SEVERE	
	DESCRIPTION OF CU	RRENT CONDITIONS:		
	Small beach with	an eroding bank.		



PROPERTY DESCRIPTION:

INSPECTED BY:

DATE OF SITE VISIT:

Site # 15: Property at the End of Herring Avenue

Matt Rodrigues, C.E.T.

April 23, 2024









PROPERTY DESCRIPTION:

INSPECTED BY:

DATE OF SITE VISIT:

Site # 15: Property at the End of Herring Avenue

Matt Rodrigues, C.E.T.

April 23, 2024





SHORELINE PROTECTION INVENTORY				
PROPERTY DESCRIPTION:		INSPECTED BY:	DATE OF SITE VISIT:	
Site # 16: Right-of-Way of Du	nn Road	Matt Rodrigues, C.E.T.	April 23, 2024	
	CURRENT P	ROTECTION		
NONE	SHEET PILE WALL	ARMOUR STONE X	OTHER/DESCRIPTION	
	CURRENT	CONDITION		
GOOD	MODERATE X	POOR	SEVERE	
	DESCRIPTION OF CU	RRENT CONDITIONS:		
	Beach with son	ne armour stone		



PROPERTY DESCRIPTION:

INSPECTED BY:

DATE OF SITE VISIT:

Site # 16: Right-of-Way of Dunn Road

Matt Rodrigues, C.E.T.

April 23, 2024








PROPERTY DESCRIPTION: INSPECTED BY:

Site # 16: Right-of-Way of Dunn Road

Matt Rodrigues, C.E.T.

DATE OF SITE VISIT:

April 23, 2024





SHORELINE PROTECTION INVENTORY				
PROPERTY DESCRIPTION:		INSPECTED BY:	DATE OF SITE VISIT:	
Site # 17: Colchester Beach Pr	operty	Matt Rodrigues, C.E.T.	April 23, 2024	
	CURRENT F	PROTECTION		
NONE X	SHEET PILE WALL	ARMOUR STONE	OTHER/DESCRIPTION	
	CURRENT	CONDITION		
GOOD X	MODERATE	POOR	SEVERE	
	DESCRIPTION OF CL	JRRENT CONDITIONS:		
	Sand beach in	good condition.		



PROPERTY DESCRIPTION:

INSPECTED BY:

DATE OF SITE VISIT:

Site # 17: Colchester Beach Property

Matt Rodrigues, C.E.T.

April 23, 2024







PROPERTY DESCRIPTION:

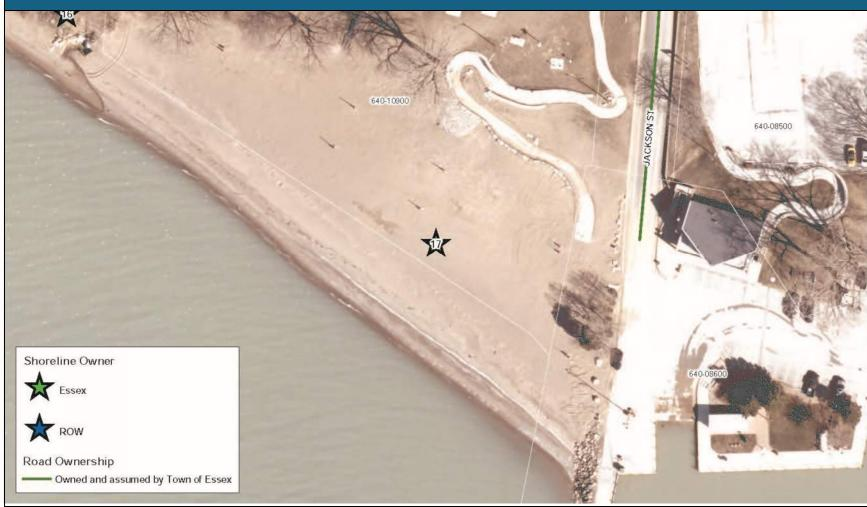
INSPECTED BY:

DATE OF SITE VISIT:

Site # 17: Colchester Beach Property

Matt Rodrigues, C.E.T.

April 23, 2024





SHORELINE PROTECTION INVENTORY				
PROPERTY DESCRIPTION:		INSPECTED BY:	DATE OF SITE VISIT:	
Site # 18: Right-of-Way of Syd	lenham Street	Matt Rodrigues, C.E.T.	April 23, 2024	
	CURRENT P	ROTECTION		
NONE X	SHEET PILE WALL	ARMOUR STONE	OTHER/DESCRIPTION	
	CURRENT	CONDITION		
GOOD	MODERATE	POOR X	SEVERE	
	DESCRIPTION OF CU	RRENT CONDITIONS:		
	Property with a	n eroding bank.		



PROPERTY DESCRIPTION:

INSPECTED BY:


DATE OF SITE VISIT:

Site # 18: Right-of-Way of Sydenham Street

Matt Rodrigues, C.E.T.

April 23, 2024







PROPERTY DESCRIPTION:

INSPECTED BY:

DATE OF SITE VISIT:

Site # 18: Right-of-Way of Sydenham Street

Matt Rodrigues, C.E.T.

April 23, 2024





SHORELINE PROTECTION INVENTORY					
PROPERTY DESCRIPTION:		INSPECTED BY:	DATE OF SITE VISIT:		
Site # 19: Colchester Water Tro Property	Site # 19: Colchester Water Treatment Plant Pump Station Property		April 23, 2024		
	CURRENT P	ROTECTION			
NONE	SHEET PILE WALL	ARMOUR STONE X	OTHER/DESCRIPTION		
	CURRENT	CONDITION			
GOOD	MODERATE X	POOR	SEVERE		
	DESCRIPTION OF CU	RRENT CONDITIONS:			
	Armour stone wall	in decent condition.			



PROPERTY DESCRIPTION:


INSPECTED BY:

DATE OF SITE VISIT:

Site # 19: Colchester Water Treatment Plant Pump Station Property

Matt Rodrigues, C.E.T.

April 23, 2024





PROPERTY DESCRIPTION:

INSPECTED BY:

DATE OF SITE VISIT:

Site # 19: Colchester Water Treatment Plant Pump Station Property

Matt Rodrigues, C.E.T.

April 23, 2024

LOCATION MAP Shoreline Owner Road Ownership Privately Owned



SHORELINE PROTECTION INVENTORY				
PROPERTY DESCRIPTION:		INSPECTED BY:	DATE OF SITE VISIT:	
Site # 20: Right-of-Way of Clit	herow Street	Matt Rodrigues, C.E.T.	April 23, 2024	
	CURRENT P	ROTECTION		
NONE	SHEET PILE WALL	ARMOUR STONE X	OTHER/DESCRIPTION	
	CURRENT	CONDITION		
GOOD	MODERATE	POOR X	SEVERE	
	DESCRIPTION OF CU	RRENT CONDITIONS:		
	Armour stone wal	l in poor condition.		



PROPERTY DESCRIPTION:

INSPECTED BY:

DATE OF SITE VISIT:

Site # 20: Right-of-Way of Clitherow Street

Matt Rodrigues, C.E.T.

April 23, 2024









PROPERTY DESCRIPTION:

INSPECTED BY:

DATE OF SITE VISIT:

Site # 20: Right-of-Way of Clitherow Street

Matt Rodrigues, C.E.T.

April 23, 2024





SHORELINE PROTECTION INVENTORY				
PROPERTY DESCRIPTION:		INSPECTED BY:	DATE OF SITE VISIT:	
Site # 21: Right-of-Way of Vice	toria Street	Matt Rodrigues, C.E.T.	April 25, 2024	
	CURRENT P	ROTECTION		
NONE	SHEET PILE WALL	ARMOUR STONE X	OTHER/DESCRIPTION	
	CURRENT (CONDITION		
GOOD	MODERATE	POOR	SEVERE	
	DESCRIPTION OF CU	RRENT CONDITIONS:		
Heavy l	orush area; unable to get to ge	t to armour stone to confirm c	ondition.	



PROPERTY DESCRIPTION:

INSPECTED BY:

DATE OF SITE VISIT:

Site # 21: Right-of-Way of Victoria Street

Matt Rodrigues, C.E.T.

April 25, 2024







PROPERTY DESCRIPTION:


INSPECTED BY:

DATE OF SITE VISIT:

Site # 21: Right-of-Way of Victoria Street

Matt Rodrigues, C.E.T.

April 25, 2024





SHORELINE PROTECTION INVENTORY							
PROPERTY DESCRIPTION:		INSPECTED BY:	DATE OF SITE VISIT:				
Site # 22: Right-of-Way of Par	Site # 22: Right-of-Way of Park Street		April 25, 2024				
CURRENT PROTECTION							
NONE	SHEET PILE WALL	ARMOUR STONE X	OTHER/DESCRIPTION				
	CURRENT CONDITION						
GOOD	MODERATE	POOR X	SEVERE				
	DESCRIPTION OF CURRENT CONDITIONS:						
Armour stone wall in poor condition.							



PROPERTY DESCRIPTION:

INSPECTED BY:

DATE OF SITE VISIT:

Site # 22: Right-of-Way of Park Street

Matt Rodrigues, C.E.T.

April 25, 2024







PROPERTY DESCRIPTION: INSPECTED BY: DATE OF SITE VISIT:

Site # 22: Right-of-Way of Park Street Matt Rodrigues, C.E.T. April 25, 2024





SHORELINE PROTECTION INVENTORY							
PROPERTY DESCRIPTION:		INSPECTED BY:	DATE OF SITE VISIT:				
Site # 23: Right-of-Way of Iler Beach Road		Matt Rodrigues, C.E.T.	April 25, 2024				
	CURRENT PROTECTION						
NONE X	SHEET PILE WALL	ARMOUR STONE	OTHER/DESCRIPTION				
	CURRENT CONDITION						
GOOD	MODERATE X	POOR	SEVERE				
	DESCRIPTION OF CURRENT CONDITIONS:						
Beach blocked by heavy brush .							



PROPERTY DESCRIPTION:

INSPECTED BY:

DATE OF SITE VISIT:

Site # 23: Right-of-Way of Iler Beach Road

Matt Rodrigues, C.E.T.

April 25, 2024







PROPERTY DESCRIPTION:

INSPECTED BY:

DATE OF SITE VISIT:

Site # 23: Right-of-Way of Iler Beach Road

Matt Rodrigues, C.E.T.

April 25, 2024





OPERTY DESCRIPTION: e # 24: Right-of-Way of Twin G		INSPECTED BY:	DATE OF SITE VISIT:				
e # 24: Right-of-Way of Twin G							
	ite # 24: Right-of-Way of Twin Gables Drive		April 25, 2024				
	CURRENT PROTECTION						
NONE	SHEET PILE WALL	ARMOUR STONE X	OTHER/DESCRIPTION Concrete				
	CURREN	T CONDITION					
GOOD	MODERATE	POOR X	SEVERE				
	DESCRIPTION OF O	CURRENT CONDITIONS:					
	Armour stone and concre	te in below average condition.	,				



PROPE2RTY DESCRIPTION:

INSPECTED BY:

DATE OF SITE VISIT:

Site # 24: Right-of-Way of Twin Gables Drive

Matt Rodrigues, C.E.T.

April 25, 2024







PROPERTY DESCRIPTION:


INSPECTED BY:

DATE OF SITE VISIT:

Site # 24: Right-of-Way of Twin Gables Drive

Matt Rodrigues, C.E.T.

April 25, 2024







PROPERTY DESCRIPTION:

INSPECTED BY:

DATE OF SITE VISIT:

Site # 24: Right-of-Way of Twin Gables Drive

Matt Rodrigues, C.E.T.

April 25, 2024





SHORELINE PROTECTION INVENTORY							
PROPERTY DESCRIPTION:		INSPECTED BY:	DATE OF SITE VISIT:				
Site # 25: Right-of-Way of Arner Townline		Matt Rodrigues, C.E.T.	April 25, 2024				
CURRENT CONDITION							
NONE	SHEET PILE WALL	ARMOUR STONE X	OTHER/DESCRIPTION				
	CURRENT CONDITION						
GOOD	MODERATE	POOR X	SEVERE				
	DESCRIPTION OF CURRENT CONDITIONS:						
Armour Stone wall in poor condition.							



PROPERTY DESCRIPTION:

INSPECTED BY:

DATE OF SITE VISIT:

Site # 25: Right-of-Way of Arner Townline

Matt Rodrigues, C.E.T.

April 25, 2024







PROPERTY DESCRIPTION:

INSPECTED BY:

DATE OF SITE VISIT:

Site # 25: Right-of-Way of Arner Townline

Matt Rodrigues, C.E.T.

April 25, 2024



